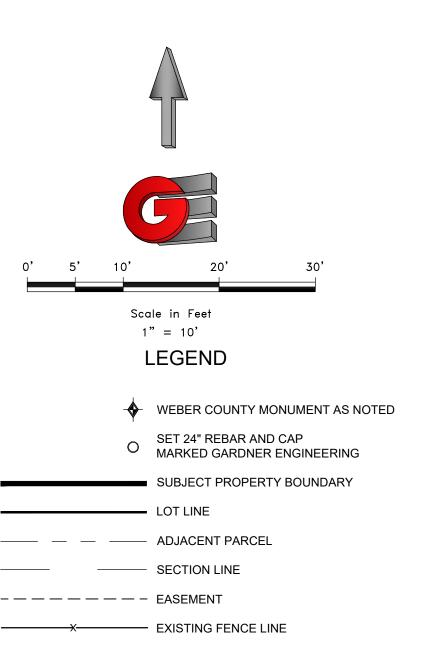


RECORD PARCEL 200280015 BOUNDARY DESCRIPTION

TRACT OF LAND SITUATED IN THE SOUTHWEST QUARTER OF SECTION 18, TOWNSHIP 6 NORTH, RANGE 1 EAST, SALT LAKE BASE AND MERIDIAN.U S SURVEY, WEBER COUNTY, UTAH. BEING MORE PARTICULARLY DESCRIBED AS FOLLOWS: COMMENCING AT THE SOUTH QUARTER CORNER OF SECTION 18, AS MONUMENTED BY A BLM BRASS CAP; THENCE SOUTH83D26'33" WEST 172.26 FEET ALONG THE SOUTH LINE OF THE SOUTHWEST QUARTER OF SAID SECTION 18; THENCE NORTH 06D33'27"WEST 611.22 FEET TO A GEAR SPIKE AND WASHER; THENCE SOUTH54D08'40" WEST 67.50 FEET; THENCE NORTH 34D06'20" WEST 69.00FEET TO THE POINT OF BEGINNING; RUNNING THENCE NORTH 34D06'20"WEST 15.24 FEET; THENCE NORTH 40D25'09" EAST 45.59 FEET; THENCE NORTH 38D10'48" EAST 22.99 FEET; THENCE SOUTH 50D01'43"EAST 12.13 FEET; THENCE SOUTH 11D19'27" EAST 3.90 FEET; THENCE SOUTH 40D01'36" WEST 70.34 FEET TO THE POINT OF BEGINNING. SUBJECT TO A UTAH LIGHT AND POWER COMPANY PIPELINE RIGHT OF WAY.

RECORD PARCEL 200280028 BOUNDARY DESCRIPTION

TRACT OF LAND IN SITUATED IN THE SOUTHWEST QUARTER OF SECTION18, TOWNSHIP 6 NORTH, RANGE 1 EAST, SALT LAKE BASE & MERIDIAN, US SURVEY, WEBER COUNTY, UTAH, BEING MORE PARTICULARLY DESCRIBED AS FOLLOWS: COMMENCING AT THE SOUTH QUARTER CORNER OF SECTION 18 AS MONUMENTED BY A BLM BRASS CAP, THENCE SOUTH83D26'33" WEST 172.26 FEET ALONG THE SOUTH LINE OF THE SOUTHWEST QUARTER OF SAID SECTION 18, THENCE NORTH 06D33'27"WEST 611.22 FEET TO A GEAR SPIKE AND WASHER, THENCE SOUTH54D08'40" WEST 17.33 FEET TO A REBAR AND CAP, THE TRUE POINT OF BEGINNING, THENCE SOUTH 54D08'40" WEST 50.17 FEET TO A REBAR AND CAP, THENCE NORTH 34D06'20" WEST 69.00 FEET TO A REBAR AND CAP, THENCE NORTH 40D01'36" EAST 70.34 FEET TO A REBAR AND CAP, THENCE SOUTH 11D19'27" EAST 30.30 FEET TO A REBAR AND CAP, THENCE SOUTH 19D43'27" EAST 28.42 FEET TO A REBAR AND CAP, THENCE NORTH 70D16'33" EAST 9.00 FEET TO A NAIL AND WASHER, THENCE SOUTH 19D43'27" EAST 29.94 FEET TO A REBAR AND CAP, AND THE POINT OF BEGINNING. TOGETHER WITH AN EASEMENT FOR INGRESS/EGRESS TO PARKING AS FOLLOWS: AN EASEMENT ACROSS A TRACT OF LAND KNOWN AS LOT16-B OF THE HERMITAGE SUBDIVISION, SITUATED IN THE SOUTHWEST QUARTER OF SECTION 18, TOWNSHIP 6 NORTH, RANGE 1 EAST, SALT LAKE BASE & MERIDIAN US SURVEY, WEBER COUNTY, UTAH, SAID LOT16 HAS BEEN DIVIDED INTO TWO PARCELS, HEREINAFTER REFERRED TO AS LOT 16-A (THE SOUTHWESTERLY PORTION) AND LOT 16-B (THE NORTHWESTERLY PORTION) AND IS MORE PARTICULARLY SET FORTH ON SURVEY PLAT ENTITLED "BOUNDARY ADJUSTMENT, LOT 16, HERMITAGE SUBDIVISION, DRAWING ME 03-73, "AND MADE PART HEREOF BY THIS REFERENCE; SAID EASEMENT IS SITUATED ON LOT 16-B AND IS FOR THE USE OF THE OWNERS OF LOT 16-A AND 16-B AS AN AREA FOR INGRESS/EGRESS TO THE PARKING AND/OR GARAGES/CARPORTS OF BOTH OWNERS, AND IS MORE PARTICULARLY DESCRIBED AS FOLLOWS: COMMENCING AT THE SOUTHWESTERLY CORNER OF LOT 16-B, THE TRUE POINT OF BEGINNING, THENCE NORTH 19D43'27" WEST 29.94FEET ALONG THE NORTHEASTERLY BOUNDARY OF LOT 16-A, THENCE NORTH 70D16'33" EAST 21.88 FEET, THENCE SOUTH 58D24'42"EAST 9.30 FEET, THENCE SOUTH 89D08'19" EAST 8.61 FEET, THENCE NORTH 57D22'34" EAST 8.85 FEET, THENCE SOUTH 35D51'20" EAST8.45 FEET TO THE SOUTHEASTERLY LINE OF LOT 16-B, THENCE SOUTH54D08'40" WEST 48.64 FEET ALONG THE SOUTHEASTERLY LINE OF LOT 16-B TO THE POINT OF BEGINNING.






NARRATIVE

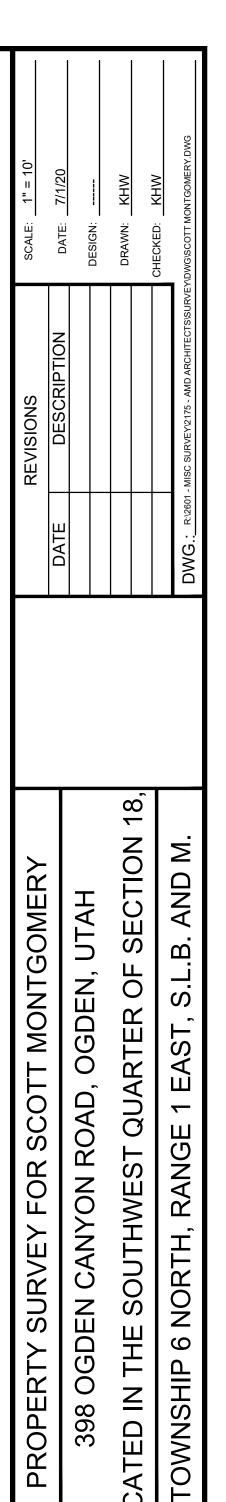
THE PURPOSE OF THIS SURVEY WAS TO ESTABLISH AND SET THE PROPERTY CORNERS OF THE PARCEL AS SHOWN AND DESCRIBED HEREON. THE SURVEY WAS ORDERED BY AMD ARCHITECTURE. THE BASIS OF BEARING IS THE SOUTH LINE OF THE SOUTHWEST QUARTER OF SECTION 18, TOWNSHIP 6 NORTH, RANGE 1 EAST, OF THE SALT LAKE BASE AND MERIDIAN WHICH BEARS SOUTH 83°26'49" WEST, WEBER COUNTY, UTAH NORTH, NAD 83 STATE PLANE GRID BEARING. THE BOUNDARY WAS DETERMINED BUY WARRANTY DEED RECORDED AS ENTRY NUMBER 3109326, AND DEEDS OF ADJOINING PROPERTY OWNERS. RECORD OF SURVEY NUMBER 3341, AND THE DEDICATED PLAT OF MEU SONHO SUBDIVISION WERE ALSO USED TO DETERMINE BOUNDARY LOCATION ALONG WITH THE FOUND MONUMENTS AS SHOWN AND DESCRIBED HEREON.

SURVEYOR'S CERTIFICATE

I, KLINT H. WHITNEY, DO HEREBY CERTIFY THAT I AM A LICENSED PROFESSIONAL LAND SURVEYOR IN THE STATE OF UTAH AND THAT I HOLD CERTIFICATE NO. 8227228 IN ACCORDANCE WITH TITLE 58, CHAPTER 22, OF THE PROFESSIONAL ENGINEERS AND LAND SURVEYORS ACT; I FURTHER CERTIFY THAT BY AUTHORITY OF THE OWNERS I HAVE COMPLETED A SURVEY OF THE PROPERTY DESCRIBED ON THIS RECORD OF SURVEY PLAT IN ACCORDANCE WITH SECTION 17-23-20 AND HAVE VERIFIED ALL MEASUREMENTS; THAT THE REFERENCE MONUMENTS SHOWN ON THIS RECORD OF SURVEY PLAT ARE LOCATED AS INDICATED AND ARE SUFFICIENT TO RETRACE OR REESTABLISH THIS SURVEY; AND THAT THE INFORMATION SHOWN HEREIN IS SUFFICIENT TO ACCURATELY ESTABLISH THE LATERAL BOUNDARIES OF THE HEREIN DESCRIBED TRACT OF REAL PROPERTY.

SIGNED THIS 13TH DAY OF SEPTEMBER . 2021





J