
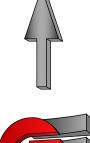
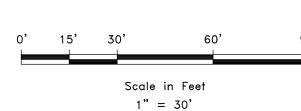


RECORD BOUNDARY DESCRIPTION

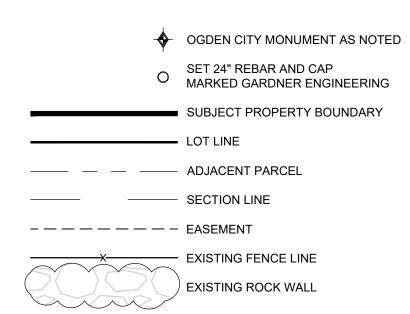
ALL OF LOT 44 AND PART OF LOT 45, JUMPOFF CANYON SUBDIVISION,NO. 3, OGDEN CITY, WEBER COUNTY, UTAH, DESCRIBED AS FOLLOWS: BEGININNG AT THE NORTHWEST CORNER OF LOT 44 SAID SUBDIVISION AND RUNNING THENCE NORTH 89D39'29" EAST 218.63 FEET TO THE NORTHEAST CORNER OF LOT 44, THENCE SOUTH 00D25'44" WEST 94.09FEET TO THE SOUTHEAST CORNER OF LOT 45, THENCE SOUTH 88D02'50"WEST 163.06 FEET TO THE SOUTHWEST CORNER OF SAID LOT 44,THENCE ALONG THE WESTERLY LINE OF LOT 44 THE FOLLOWING TWO COURSES; (1) NORTH 31D20'00" WEST 44.12 FEET (2) ALONG 560FOOT RADIUS CURVE TO THE RIGHT 68.62 FEET THROUGH A CENTRAL ANGLE OF 7D01'16" TO THE POINT OF BEGINNING.







LEGEND




NARRATIVE

THE PURPOSE OF THIS SURVEY WAS TO ESTABLISH AND SET THE PROPERTY CORNERS OF THE PARCEL AS SHOWN AND DESCRIBED HEREON. THE SURVEY WAS ORDERED BY JOSHUA WIGANT. THE BASIS OF BEARING IS THE CENTER LINE OF HARRISON BOULEVARD BETWEEN 400 NORTH AND 550 NORTH, WHICH BEARS NORTH 00°42'51" EAST, WEBER COUNTY, UTAH NORTH, NAD 83 STATE PLANE GRID BEARING. RECORD BEARINGS HAVE BEEN ROTATED TO STATE PLANE AS SHOWN HEREON. THE BOUNDARY WAS DETERMINED BUY WARRANTY DEED RECORDED AS ENTRY NUMBER 2182024, AND DEEDS OF ADJOINING PROPERTY OWNERS. THE DEDICATED PLATS OF JUMPOFF CANYON SUBDIVISION NO. 3, SCENIC VIEW ESTATES WERE ALSO USED TO DETERMINE BOUNDARY LOCATION ALONG WITH THE FOUND MONUMENTS AS SHOWN AND DESCRIBED HEREON.

SURVEYOR'S CERTIFICATE

I, KLINT H. WHITNEY, DO HEREBY CERTIFY THAT I AM A LICENSED PROFESSIONAL LAND SURVEYOR IN THE STATE OF UTAH AND THAT I HOLD CERTIFICATE NO. 8227228 IN ACCORDANCE WITH TITLE 58, CHAPTER 22, OF THE PROFESSIONAL ENGINEERS AND LAND SURVEYORS ACT; I FURTHER CERTIFY THAT BY AUTHORITY OF THE OWNERS I HAVE COMPLETED A SURVEY OF THE PROPERTY DESCRIBED ON THIS RECORD OF SURVEY PLAT IN ACCORDANCE WITH SECTION 17-23-20 AND HAVE VERIFIED ALL MEASUREMENTS; THAT THE REFERENCE MONUMENTS SHOWN ON THIS RECORD OF SURVEY PLAT ARE LOCATED AS INDICATED AND ARE SUFFICIENT TO RETRACE OR REESTABLISH THIS SURVEY; AND THAT THE INFORMATION SHOWN HEREIN IS SUFFICIENT TO ACCURATELY ESTABLISH THE LATERAL BOUNDARIES OF THE HEREIN DESCRIBED TRACT OF REAL PROPERTY.

SIGNED THIS 6TH DAY OF OCTOBER , 202



S1

650 NORTH