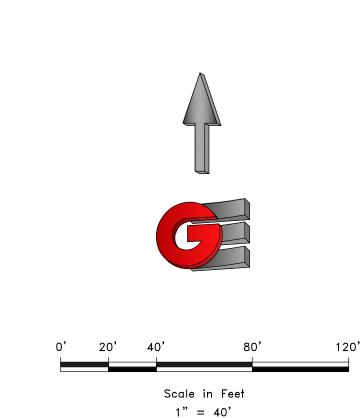
NORTHEAST CORNER SEC. 17 -T5N, R2W, S.L.B.&M. (FOUND 3" WEBER COUNTY BRASS CAP MONUMENT 6" BELOW THE ROAD SURFACE DATED 1980, FAIR CONDITION) LAREN A & **TONI GEORGE** 0905750109 HAL ETAL **KYLER** WHISENANT HENNEFER 090750161 090750130 GREGORY & VALENTINA LEDGER BRECHBILL, TRAVIS & NICHOLSON, HILLARY & TRAVIS HILLARY NICHOLSON 090750279 **BRECHBILL** 090750278 09070273 **GREGORY & VALENTINA LEDGER** 090750202 POINT OF BEGINNING S89°47'40"E 571.93' EXISTING DRIVEWAY \_S89°49'26"W 290.95'— **─** 33.00' <del>-</del> GREGORY L & VALENTINA LEDGER JELACA, MELISSA 090750105 090750178 0.45 ACRES N89°38'40"W 282.67' COMBS FAMILY REVOCABLE LIVING TRUST 090750005

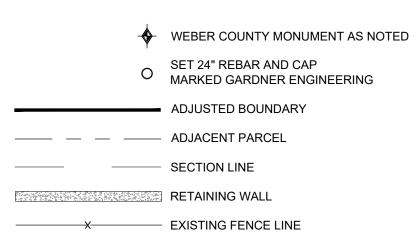
## **BOUNDARY DESCRIPTION**

PART OF THE NORTHEAST QUARTER OF SECTION 17, TOWNSHIP 5 NORTH, RANGE 2 WEST, SALT LAKE BASE AND MERIDIAN, U.S. SURVEY:BEGINNING AT A POINT ON THE WEST RIGHT OF WAY OF 4300 SOUTH; SAID POINT BEING LOCATED SOUTH 00°40'56" WEST 490.28 FEET ALONG THE EAST LINE OF SAID NORTHEAST QUARTER, AND NORTH 90°00'00" WEST 33.00 FEET FROM THE NORTHEAST CORNER OF SAID SECTION 17; RUNNING THENCE ALONG SAID RIGHT OF WAY SOUTH 00°40'55" WEST 20.00 FEET; THENCE SOUTH 89°49'26" WEST 290.95 FEET; THENCE SOUTH 00°00'18" EAST 148.52 FEET; THENCE NORTH 89°38'40" WEST 282.67 FEET THENCE NORTH 00°38'42" EAST 169.72 FEET; THENCE SOUTH 89°47'40" EAST 571.93 FEET TO THE POINT OF BEGEINNING. CONTAINING 0.45 ACRES.





## LEGEND



## NARRATIVE


THE PURPOSE OF THIS SURVEY WAS TO ESTABLISH AND SET THE PROPERTY CORNERS OF THE PARCEL AS SHOWN AND DESCRIBED HEREON. THE SURVEY WAS ORDERED BY TINA LEDGER. THE BASIS OF BEARING IS THE EAST LINE OF THE NORTHEAST QUARTER OF SECTION 17, TOWNSHIP 5 NORTH, RANGE 2 WEST, OF THE SALT LAKE BASE AND MERIDIAN WHICH BEARS SOUTH 0°40'56" WEST WEBER COUNTY GRID BEARING. THE BOUNDARY WAS DETERMINED BY THE WARRANTY DEED RECORDED AS ENTRY NUMBER 2976436 ALONG WITH THE FOUND MONUMENTS AS SHOWN AND DESCRIBED HEREON.


## SURVEYOR'S CERTIFICATE

I, KLINT H. WHITNEY, DO HEREBY CERTIFY THAT I AM A LICENSED PROFESSIONAL LAND SURVEYOR IN THE STATE OF UTAH AND THAT I HOLD CERTIFICATE NO. 8227228 IN ACCORDANCE WITH TITLE 58, CHAPTER 22, OF THE PROFESSIONAL ENGINEERS AND LAND SURVEYORS ACT; I FURTHER CERTIFY THAT BY AUTHORITY OF THE OWNERS I HAVE COMPLETED A SURVEY OF THE PROPERTY DESCRIBED ON THIS RECORD OF SURVEY PLAT IN ACCORDANCE WITH SECTION 17-23-20 AND HAVE VERIFIED ALL MEASUREMENTS; THAT THE REFERENCE MONUMENTS SHOWN ON THIS RECORD OF SURVEY PLAT ARE LOCATED AS INDICATED AND ARE SUFFICIENT TO RETRACE OR REESTABLISH THIS SURVEY; AND THAT THE INFORMATION SHOWN HEREIN IS SUFFICIENT TO ACCURATELY ESTABLISH THE LATERAL BOUNDARIES OF THE HEREIN DESCRIBED TRACT OF REAL PROPERTY.

SIGNED THIS 26TH DAY OF OCTOBER, 2021.

- EAST QUARTER CORNER SEC. 17 T5N, R2W, S.L.B.&M. (FOUND 3" WEBER COUNTY BRASS CAP MONUMENT 0.4' BELOW ROAD SURFACE DATED 1963 FAIR CONDITION)





SECTION .B. AND M. AST QUARTER OF SANGE 2 WEST, S.L.E

4885 SOUTH 4300 \ OCATED IN THE NORTHEATOWNSHIP 5 NORTH, RA



**S1**