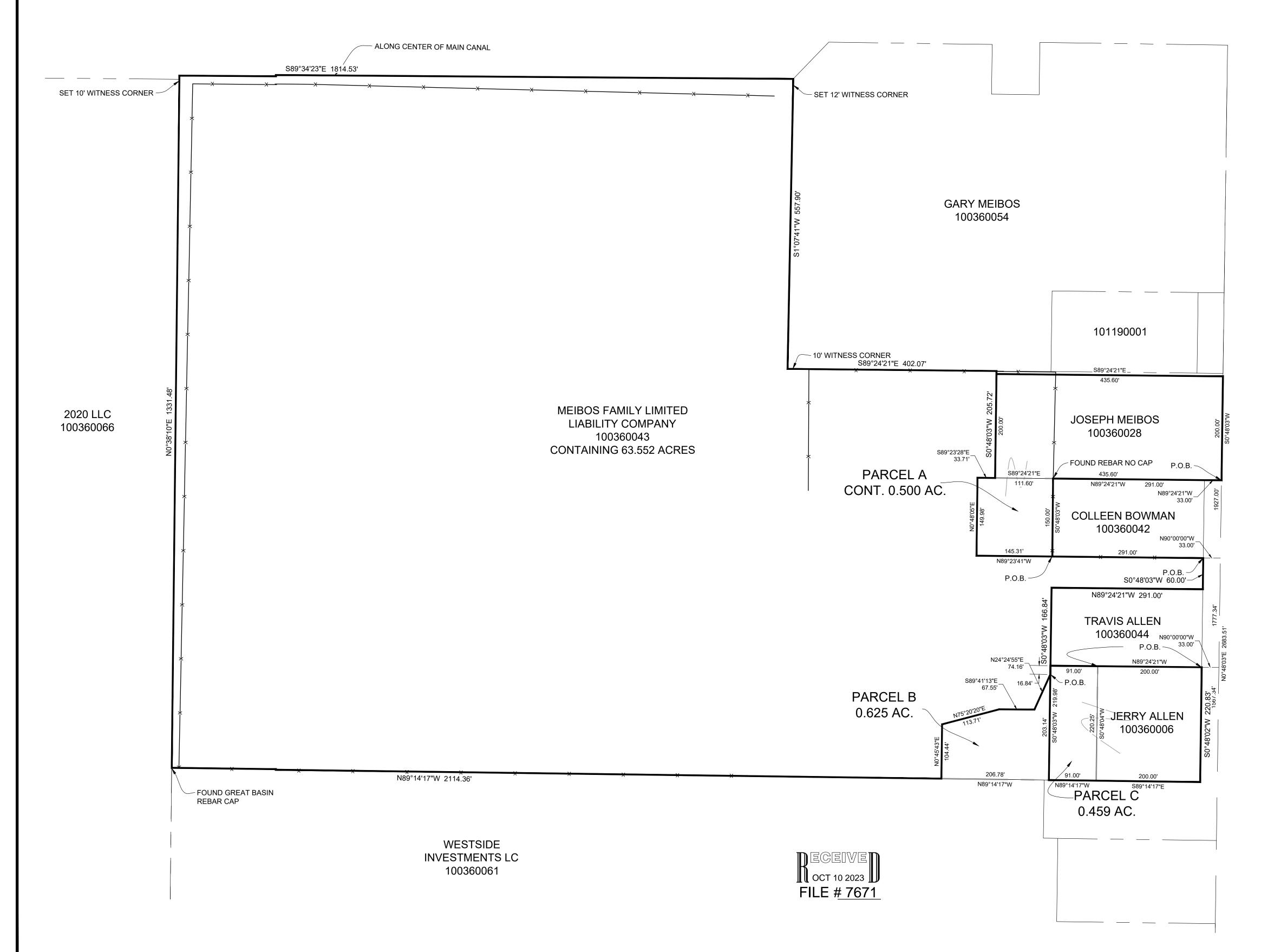
GARY MEIBOS 100360004



PARCEL A BOUNDARY DESCRIPTION

A PART OF THE SOUTHEAST QUARTER OF SECTION 14, TOWNSHIP 6 NORTH, RANGE 3 WEST, OF THE SALT LAKE BASE AND MERIDIAN. BEGINNING AT A POINT BEING LOCATED NORTH 00°48'03" EAST 1777.34 FEET ALONG THE SOUTH LINE OF SAID SOUTHEAST QUARTER AND NORTH 90°00'00" WEST 33.00 FEET AND NORTH 89°23'41" WEST 291.00 FEET FROM THE SOUTHEAST CORNER OF SAID SOUTHEAST QUARTER; RUNNING THENCE NORTH 89°23'41" WEST 145.31

FEET: THENCE NORTH 00°48'05" EAST 149.98 FEET: THENCE SOUTH 89°23'28" EAST 33.71 FEET: THENCE SOUTH 89°24'21" EAST 111.60 FEET; THENCE SOUTH 00°48'03" WEST 150.00 FEET TO THE POINT OF BEGINNING. CONTAINING 0.500 ACRES.

PARCEL B BOUNDARY DESCRIPTION

A PART OF THE SOUTHEAST QUARTER OF SECTION 14, TOWNSHIP 6 NORTH, RANGE 3 WEST, OF THE SALT LAKE BEGINNING AT A POINT BEING LOCATED NORTH 00°48'03" EAST 1567.34 FEET ALONG THE SOUTH LINE OF SAID SOUTHEAST QUARTER AND NORTH 90°00'00" WEST 33.00 FEET AND NORTH 89°24'21" WEST 291.00 FEET AND SOUTH 00°48'03" WEST 16.84 FEET FROM THE SOUTHEAST CORNER OF SAID SOUTHEAST QUARTER; RUNNING

THENCE SOUTH 00°48'03" WEST 203.14 FEET: THENCE NORTH 89°14'17" WEST 206.78 FEET: THENCE NORTH 00°45'43" EAST 104.44 FEET; THENCE NORTH 75°20'20" EAST 113.71 FEET; THENCE SOUTH 89°41'13" EAST 67.55 FEET; THENCE NORTH 24°24'55" EAST 74.16 FEET TO THE POINT OF BEGINNING. CONTAINING 0.625 ACRES.

PARCEL C BOUNDARY DESCRIPTION

A PART OF THE SOUTHEAST QUARTER OF SECTION 14, TOWNSHIP 6 NORTH, RANGE 3 WEST, OF THE SALT LAKE BASE AND MERIDIAN.

BEGINNING AT A POINT BEING LOCATED NORTH 00°48'03" EAST 1567.34 FEET ALONG THE SOUTH LINE OF SAID SOUTHEAST QUARTER AND NORTH 90°00'00" WEST 33.00 FEET AND NORTH 89°24'21" WEST 200.00 FEET FROM THE SOUTHEAST CORNER OF SAID SOUTHEAST QUARTER; RUNNING THENCE SOUTH 00°48'04" WEST 220.25 FEET: THENCE NORTH 89°14'17" WEST 91.00 FEET: THENCE NORTH 00°48'03" EAST 219.98 FEET: THENCE SOUTH 89°24'21" EAST 91.00 FEET TO THE POINT OF BEGINNING. CONTAINING 0.459 ACRES.

PARCEL C AND 100360006 COMBINED BOUNDARY DESCRIPTION

A PART OF THE SOUTHEAST QUARTER OF SECTION 14, TOWNSHIP 6 NORTH, RANGE 3 WEST, OF THE SALT LAKE BASE AND MERIDIAN.

BEGINNING AT A POINT BEING LOCATED NORTH 00°48'03" EAST 1567.34 FEET ALONG THE SOUTH LINE OF SAID SOUTHEAST QUARTER AND NORTH 90°00'00" WEST 33.00 FEET FROM THE SOUTHEAST CORNER OF SAID SOUTHEAST QUARTER; RUNNING THENCE SOUTH SOUTH 00°48'03" WEST 220.83 FEET; THENCE NORTH 89°14'17" WEST 291.00 FEET; THENCE NORTH 00°48'03" EAST 219.98 FEET; THENCE SOUTH 89°24'21" EAST 291.00 FEET TO THE POINT OF BEGINNING. CONTAINING 1.472 ACRES

PARCEL A AND 100360028 COMBINED BOUNDARY DESCRIPTION

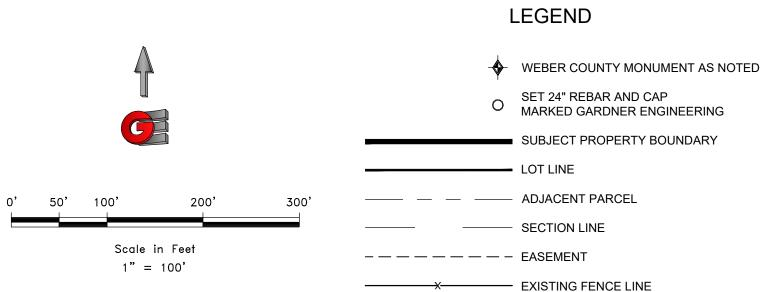
A PART OF THE SOUTHEAST QUARTER OF SECTION 14, TOWNSHIP 6 NORTH, RANGE 3 WEST, OF THE SALT LAKE BASE AND MERIDIAN.

BEGINNING AT A POINT BEING LOCATED NORTH 00°48'03" EAST 1927.00 FEET ALONG THE SOUTH LINE OF SAID SOUTHEAST QUARTER FROM THE SOUTHEAST CORNER OF SAID SOUTHEAST QUARTER; RUNNING THENCE NORTH 89°24'21" WEST 324.00 FEET; THENCE SOUTH 00°48'03" WEST 150.00 FEET; THENCE NORTH 89°23'41" WEST 145.31 FEET; THENCE NORTH 00°48'05" EAST 149.98 FEET; THENCE SOUTH 89°23'28" EAST 33.71 FEET THENCE NORTH 00°48'03" EAST 200.00 FEET; THENCE SOUTH 89°24'21" EAST 435.60 FEET TO THE EAST LINE OF SAID SOUTHEAST QUARTER; THENCE SOUTH 00°48'03" WEST 200.00 FEET TO THE POINT OF BEGINNING. CONTAINING 2.500 ACRES.

PARCEL 100360043 REMAINING BOUNDARY DESCRIPTION

A PART OF THE SOUTHEAST QUARTER OF SECTION 14, TOWNSHIP 6 NORTH, RANGE 3 WEST, OF THE SALT LAKE

BASE AND MERIDIAN. BEGINNING AT A POINT ON THE WEST RIGHT-OF-WAY LINE OF 6700 WEST STREET BEING LOCATED NORTH 00°48'03" EAST 1777.34 FEET ALONG THE SOUTH LINE OF SAID SOUTHEAST QUARTER AND NORTH 90°00'00" WEST 33.00 FEET FROM THE SOUTHEAST CORNER OF SAID SOUTHEAST QUARTER; RUNNING THENCE ALONG SAID WEST RIGHT-OF-WAY LINE SOUTH 00°48'03" WEST 60.00 FEET: THENCE NORTH 89°24'21" WEST 291.00 FEET: THENCE SOUTH 00°48'03" WEST 166.84 FEET; THENCE SOUTH 24°24'55" WEST 74.16 FEET; THENCE NORTH 89°41'13" WEST 67.55 FEET; THENCE SOUTH 75°20'20" WEST 113.71 FEET; THENCE SOUTH 00°45'43" WEST 104.44 FEET; THENCE NORTH 89°14'17" WEST 2114.36 FEET; THENCE NORTH 00°38'10" EAST 1331.48 FEET TO THE CENTER OF A CANAL; THENCE ALONG THE CENTER OF SAID CANAL SOUTH 89°34'23" EAST 1814.53 FEET; THENCE SOUTH 01°07'41" WEST 557.90 FEET; THENCE SOUTH 89°24'21" EAST 402.07 FEET; THENCE SOUTH 00°48'03" WEST 205.72 FEET; THENCE NORTH 89°23'28" WEST 33.71 FEET; THENCE SOUTH 00°48'05" WEST 149.98 FEET: THENCE SOUTH 89°23'41" EAST 436.31 FEET TO THE POINT OF BEGINNING. CONTAINING 63.552 ACRES.



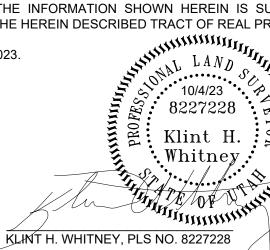
NARRATIVE

THE PURPOSE OF THIS SURVEY WAS TO ESTABLISH AND SET THE PROPERTY CORNERS OF THE PARCEL AS SHOWN AND DESCRIBED HEREON. THE SURVEY WAS ORDERED BY JOHN MEIBOS. THE BASIS OF BEARING IS THE EAST LINE OF THE SOUTHEAST QUARTER OF SECTION 14, TOWNSHIP 6 NORTH, RANGE 3 WEST, OF THE SALT LAKE BASE AND MERIDIAN WHICH BEARS NORTH 00°48'03" EAST, WEBER COUNTY, UTAH NORTH, NAD 83 STATE PLANE GRID BEARING. THE BOUNDARY WAS DETERMINED BUY WARRANTY DEEDS RECORDED AS ENTRY NUMBER 3235247, 2493392, 1806609, AND DEEDS OF ADJOINING PROPERTY OWNERS. RECORD OF SURVEY NUMBERS 294, 6625, AND THE DEDICATED PLATS OF MEIBOS ESTATES SUBDIVISION WERE ALSO USED TO DETERMINE BOUNDARY LOCATION ALONG WITH THE FOUND MONUMENTS AS SHOWN AND DESCRIBED HEREON.

SURVEYOR'S CERTIFICATE

I, KLINT H. WHITNEY, DO HEREBY CERTIFY THAT I AM A LICENSED PROFESSIONAL LAND SURVEYOR IN THE STATE OF UTAH AND THAT I HOLD CERTIFICATE NO. 8227228 IN ACCORDANCE WITH TITLE 58, CHAPTER 22, OF THE PROFESSIONAL ENGINEERS AND LAND SURVEYORS ACT; I FURTHER CERTIFY THAT BY AUTHORITY OF THE OWNERS I HAVE COMPLETED A SURVEY OF THE PROPERTY DESCRIBED ON THIS RECORD OF SURVEY PLAT IN ACCORDANCE WITH SECTION 17-23-20 AND HAVE VERIFIED ALL MEASUREMENTS; THAT THE REFERENCE MONUMENTS SHOWN ON THIS RECORD OF SURVEY PLAT ARE LOCATED AS INDICATED AND ARE SUFFICIENT TO RETRACE OR REESTABLISH THIS SURVEY; AND THAT THE INFORMATION SHOWN HEREIN IS SUFFICIENT TO ACCURATELY ESTABLISH THE LATERAL BOUNDARIES OF THE HEREIN DESCRIBED TRACT OF REAL PROPERTY.

SIGNED THIS 4TH DAY OF OCTOBER



UTAH

DUNT

Ш

 $\overline{\mathbf{B}}$

WE

603

 \circ



5