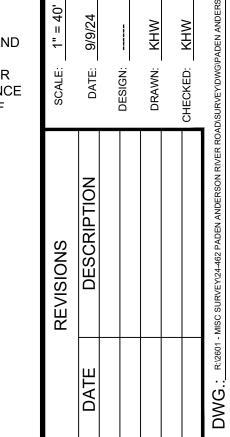
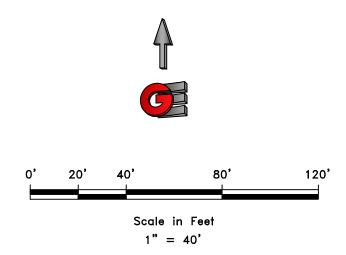
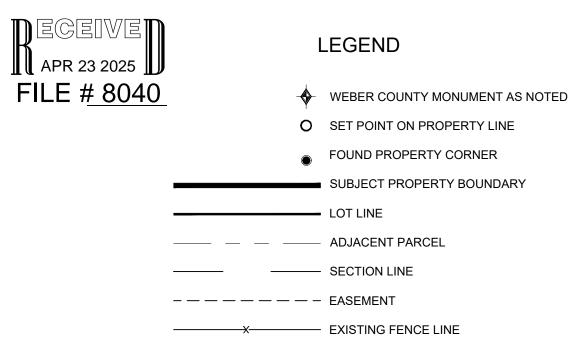
NORTH QUARTER CORNER SEC. 21, T7N, R1E, S.L.B.&M. **BRENDA DORIS** 220150050 S89°35'22"E 696.02' 33.00' CASEY & KRISA **STEWART** 220150058 CONT. 3.02 ACRES N90°00'00"W N89°47'50"W 644.76' GLACIER ONE LIMITED PARTNERSHIP 220150034 VICTORIA BARRETT 220150041 SOUTH QUARTER CORNER SEC. 21, T7N, R1E, S.L.B.&M.

BOUNDARY DESCRIPTION

A PART OF THE NORTHWEST QUARTER OF SECTION 21, TOWNSHIP 7 NORTH, RANGE 1 EAST OF THE SALT LAKE BASE AND MERIDIAN. BEGINNING AT A POINT BEING LOCATED NORTH 00°23'52" EAST 2849.76 FEET ALONG A LINE BETWEEN THE SOUTH QUARTER CORNER AND NORTH QUARTER CORNER OF SAID SECTION 21 AND NORTH 90°00'00" WEST 114.19 FEET FROM THE SOUTH QUARTER CORNER OF SAID SECTION 21, RUNNING THENCE NORTH 89°47'50" WEST 644.76 FEET TO THE EAST RIGHT-OF-WAY LINE OF RIVER ROAD; THENCE ALONG SAID EAST RIGHT-OF-WAY LINE NORTH 14°10'00" WEST 203.90 FEET; THENCE SOUTH 89°35'22" EAST 696.02 FEET; THENCE SOUTH 00°23'36" WEST 195.00 FEET TO THE POINT OF BEGINNING. CONTAINING 3.02 ACRES.








NARRATIVE

NE PURPOSE OF THIS SURVEY WAS TO ESTABLISH AND SET THE PROPERTY CORNERS OF THE PARCEL AS SHOWN AND DESCRIBED HEREON. THE SURVEY WAS ORDERED BY PADEN ANDERSON. THE BASIS OF BEARING IS THE LINE BETWEEN THE SOUTH QUARTER CORNER AND NORTH QUATER CORNER OF SECTION 21, TOWNSHIP 7 NORTH, RANGE 1 EAST OF THE SALT LAKE BASE AND WHICH BEARS NORTH 00°23°52" EAST, WEBER COUNTY, UTAH NORTH, NAD 83 STATE COUNTY WAS DETERMINED BUY WARRANTY DEED RECORDED AS TO SEEDS OF ADJOINING PROPERTY OWNERS. RECORD OF SURVEY AT OF ASPEN FALLS ESTATES CLUSTER SUBDIVISION CONTACT OF ASPEN FALLS ESTATES CLUSTER SUBDIVISION CONTACT

SURVEYOR'S CERTIFICATE

I, KLINT H. WHITNEY, DO HEREBY CERTIFY THAT I AM A LICENSED PROFESSIONAL LAND SURVEYOR IN THE STATE OF UTAH AND THAT I HOLD CERTIFICATE NO. 8227228 IN ACCORDANCE WITH TITLE 58, CHAPTER 22, OF THE PROFESSIONAL ENGINEERS AND LAND SURVEYORS ACT; I FURTHER CERTIFY THAT BY AUTHORITY OF THE OWNERS I HAVE COMPLETED A SURVEY OF THE PROPERTY DESCRIBED ON THIS RECORD OF SURVEY PLAT IN ACCORDANCE WITH SECTION 17-23-20 AND HAVE VERIFIED ALL MEASUREMENTS; THAT THE REFERENCE MONUMENTS SHOWN ON THIS RECORD OF SURVEY PLAT ARE LOCATED AS INDICATED AND ARE SUFFICIENT TO RETRACE OR REESTABLISH THIS SURVEY; AND THAT THE INFORMATION SHOWN HEREIN IS SUFFICIENT TO ACCURATELY ESTABLISH THE LATERAL BOUNDARIES OF THE HEREIN DESCRIBED TRACT OF REAL PROPERTY.

SIGNED THIS 23RD DAY OF SEPTEMBER



3938